



Review Article

Towards Cultivating Black Pepper Using Geospatial Technology for Growth Monitoring and Mapping: A Review for Small Scale Practice in Malaysia

Siti Zul Lailee Kamsan^{1*}, Wan Nor Zanariah Zainol@Abdullah², Rosnah Shamsudin³

¹Department of Basic Sciences and Engineering, Universiti Putra Malaysia Bintulu Sarawak Campus, Bintulu, 97008, Malaysia, zullaileekamsan@gmail.com

²Department of Basic Sciences and Engineering, Universiti Putra Malaysia Bintulu Sarawak Campus, Bintulu, 97008, Malaysia, wnzz@upm.edu.my

³Department of Process and Food Engineering, Faculty of Engineering, Universiti Putra Malaysia, 43400, Serdang, Selangor, Malaysia, rosnahs@upm.edu.my

*Corresponding author: Siti Zul Lailee Kamsan, Department of Basic Sciences and Engineering, Universiti Putra Malaysia Bintulu Sarawak Campus, Bintulu, 97008, Malaysia; zullaileekamsan@gmail.com

Abstract: Alternative to black pepper cultivation is crucial to level up the productivity of crops. Application of geospatial technology in black pepper cultivation which has been classified as small scale agricultural activity is seen to enhance their production. In this paper, we use a comprehensive study on journal papers, conference proceedings, formal web sites and books as fundamental sources of information. Firstly, the study reviews on current black pepper cultivation and related producers in Malaysia. Secondly, it focused on geospatial technology especially on remote sensing and crop growth monitoring that have been implemented and well established. Lastly, limitation to implement geospatial technology on black pepper cultivation in Malaysia situation was discussed. Therefore, it is predicted that geospatial technology will improve black pepper productivity and implementation of this technology on small scale cultivation requires consolidation from various agencies since it requires high investment and foundation.

Keywords: black pepper; precision farming; crop growth monitoring; crop mapping; remote sensing

Received: 14th September 2020

Received in Revised Form: 19th December 2020

Accepted: 24th December 2020

Available Online: 11th January 2021

Citation: Kamsan, S. Z. L., Zainol Abdullah, W. N. Z & Shamsudin, R. Towards cultivating black pepper using geospatial technology for growth monitoring and mapping: A review for small scale practice in Malaysia. Adv Agri Food Res J 2021; 2(1): a0000125. https://doi.org/10.36877/aafrj. a0000125

1. Introduction

Black pepper is one of the important global commodity crops with increasing demand due to its multipurpose usage in human life (Abraham, 2018). It was also known as the 3rd

most popular spices used in food ingredient (Kumar & Swarupa, 2017). In recent, black pepper is grown in about 26 countries and occupies 500,000 ha with the productivity of 790.2 kg/ha (Krishnamoorthy & Parthasarathy, 2009; Kumar *et al.*, 2017; Paduit *et al.*, 2018). Vietnam, Indonesia, Brazil, Malaysia, and Thailand were recorded among the highest production of pepper around the world (Teuscher *et al.*, 2016; Jasni *et al.*, 2017; Sanny *et al.*, 2018). Among the producer countries of black pepper, Malaysia contributes 7–8% of global market and it internationally traded as Sarawak pepper (Ravindran & Kallupurackal, 2012). However, black pepper is categorized as one of the perennial crops with high demand of nutrients (Yap, 2012a; Sulok *et al.*, 2018), low productivity due to management and pest disease problems (Rosli *et al.*, 2013; Kamarudin *et al.*, 2013; Yap & Jarroop, 2018). Therefore, maintaining black pepper productivity is important to fulfil the demand for pepper market.

The National Policy on Industry 4.0 also known as Industry 4WRD is one of the initiatives by the government of Malaysia to enhance the implementation of precision agriculture in the industry (Ministry of International Trade and Industry, 2018). Precision agriculture has been popularized since the evolution of industrial revolution (IR) was introduced in the late 1960s. The concept of precision agriculture relies on monitoring, collecting and interpreting data which enable to create growing condition that is linked together continuously (Charyulu *et al.*, 2019; Zambon *et al.*, 2019). Besides, the concept requires producers and farmers to communicate with technology rather than operating them. This process integrates the combination of information technology tools to emphasize understanding on cultivated land and improve the management, quality of produces and environment respectively (Fardusi *et al.*, 2017). Therefore, implementation of geospatial technology for black pepper cultivation is suggested to ensure the productivity of black pepper, healthy environment and profitable income in the future.

Hence, this paper has the following objectives (1) to identify the gap and requirement needed for black pepper cultivation to improve their productivity (2) to provide an overview on related geospatial technology suitable for black pepper growth monitoring and (3) to discuss the limitation of geospatial technology for small scale cultivation practices.

2. Black Pepper Cultivation Scenario in Malaysia

Black pepper is a perennial crop of humid tropics, requires an adequate amount of humidity, rainfall and temperature (Sivaraman *et al.*, 1999; Srinivasan *et al.*, 2007). Cultivation of black pepper is recommended at soils ranging from heavy soil to light sandy clays that rich in humus since nutrient absorption commonly focus on top 50 - 60 cm layer of the soil (Sivaraman *et al.*, 1999). In Malaysia, black pepper mostly cultivated in Sarawak with laterites type of soil (Oxisol). However, the inadequacy of soil nutrient is one of the crucial problems notably for supplying nutrient to the crops (Abd Hamid & Wan Yahaya, 2019).

Black pepper are recommended to be planted at 2.0 m x 2.4 m or 2.4 m x 2.4 m. Planting of cover crop and terracing are also suggested considering the hilly planting area with more than 40 degrees in most farm to conserve the soil (Malaysia Pepper Board, 2018b). Nonetheless, most of the farms in Sarawak, practising weeds cleaning with minimal consideration on the soil (Abd Hamid & Wan Yahaya, 2019) and nutrient requirement for the crop growth. Concurrently, this commodity crop experience declining in market prices (see Figures 1 and 2) as a result of domestic and international market factors.

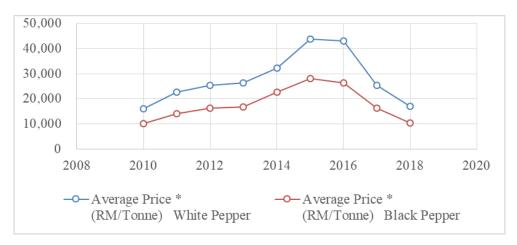


Figure 1. Average pepper price in Kuching, Sarawak (Malaysia Pepper Board, 2018).

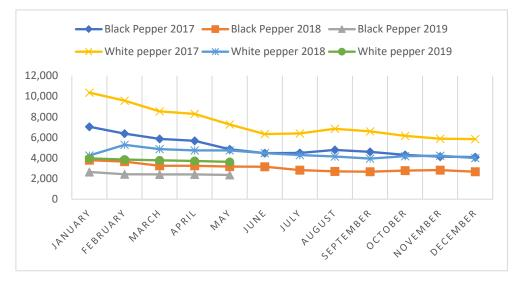
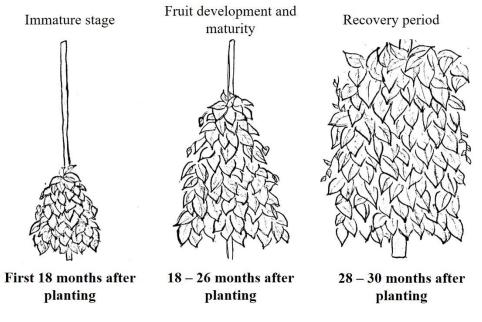


Figure 2. Composite price of black pepper and white pepper from 2017 to May 2019 (International Pepper Community, 2019).

Growth of black pepper veins requires proper fertilizer management along with their growing stages (Yap, 2012b) with good structure and water-holding capacity (Srinivasan *et al.*, 2007). Cultivation of pepper farm majorly conducted by small farmers, rarely implement the usage of technology (Bermawie *et al.*, 2019) and varies in term of soil, climatic conditions, demographic and socioeconomic (Paduit *et al.*, 2018; Rosli *et al.*, 2013).

In terms of nutrient uptake, growth of black pepper vines are influenced by macronutrients such as N, P, K, Ca and Mg (Srinivasan *et al.*, 2007; Yap, 2012a) and micronutrients such iron, zinc, manganese, molybdenum (Abd Hamid & Wan Yahaya, 2019). However, the responses by each individual vine may varies depends on its varieties, environment, and biophysical characteristic of the area. According to Yap (2012b), the growth stages of black pepper can be differentiate into three stages (refer Figure 3). However, precise information on individual vein or even at different stages are still not being discovered. Hence, the needs for implementing geospatial technology is suggested in order to fulfil this gap.



Illustrations by Zulalina Kamsan

Figure 3. Growth stages of black pepper 30 months after planting. Illustration adapted from Yap (2012b).

Although the description for black pepper needs and requirements have been explained in general, detail information is scarce since the cultivation of this crop is varying. Improvement on black pepper cultivation that have been conducted until now is summarized in Table 1.

	Purpose of the study	Geospatial instrument	Methods of Analysis	Study Gap
(Kandiannan <i>et al.</i> , 2002)	Identifying method to estimate individual leaf area-efficient	Electronic leaf area meter LI- 3000A (LI - COR)	Allometric relationship Logarithm transformation	Crop growth condition status

	Purpose of the study	Geospatial instrument	Methods of Analysis	Study Gap	
(Yap, 2012b)	Study the effect	Leaf area meter	Leaf area index	The nutrient	
	of chemical and organic fertilizers on some physiological characteristics, yield and soil	(CI - 202 Laser Area Meter	Chlorophyll content	requirement at different stages	
		Potable photosynthesis	Photosynthetic rate Transpiration rate		
		system (PPS System, model TPS 200)	One-way Analysis of Variance (ANOVA)		
	fertility	Statistical Package for Social Science (SPSS)	atistical ackage for ocial ScienceDuncan Multiple Ranged test(Yap, 2012b)		
(Hao et al.,	Understanding	Maxent software	Jackknife evaluation	Preferable	
2012)	bioclimatic distribution,	ver.2.3 GIS software	Ecological Niche Modelling (ENM)	ecology for black pepper in Malaysia	
	maximum entropy based on ecological niche modelling for black pepper cultivation	ArcView GIS ver.3.2	WorldClim bioclimatic data	Malaysia	
(Kho & Shang,	Establishment	-	W-configuration	New planting management requirement	
2016)	of new planting material		V-configuration		
	cultivation methods for high production		Single post or normal planting		
			(ANOVA) by SPSS Statistic Version 16.0		
			ROI analysis		
(Yap, 2016)	Study the effect	-	Phytohormone analysis	Specific amoun	
	of foliar fertilizer when used in combination with soil NPK fertilizer on different growth parameters of the Cultivar Semongok Aman		free amino acids analysis	of fertilizer required by singl vein	
(Sulok <i>et al</i> ., 2018)	Introducing natural farming	-	-	Soil and water availability for black pepper crop	

Purpose of the study	Geospatial instrument	Methods of Analysis	Study Gap
on black pepper cultivation			

In conclusion, there are gaps of study in black pepper cultivation and management which involve nutrient requirements and uptake by black pepper vein. Therefore, introducing geospatial technology to monitor the growth and condition of the crops may enhance the black pepper cultivation and productivity.

3. Geospatial Technology and Its Implementation in Malaysia

Geospatial technology is one of the categorizations in precision agriculture where the integration of technologies such as geographical information system (GIS), global navigation satellite system (GNSS) and remote sensing, resulting in decision making through accurate and timely manner data collection and analysis (Martinez, 2017; Prim, 2017). Data sources of geospatial can be obtained as spatial product or spectral resolution (Rudiyanto *et al.*, 2019). Analysis of geospatial application for agriculture sector may encompass biophysical characteristics, growth monitoring, yield forecasting and market prediction (Nurmiaty *et al.*, 2019).

Demand for geospatial technology and their service in Malaysia are still at the implementation level where the adaptation focusing mostly on large scale cultivation area such as for oil palm and paddy. This precision technology carried out activities which used sensor system and variable rate nutrient for crop, soil, pest diseases and water management (Geospatial Media and Communication, 2015). Therefore, by implementing the geospatial application in black pepper may improve black pepper productivity regardless of their variation in land agroecology and climate. Besides, the analysis may encompass biophysical characteristics, growth monitoring, yield forecasting and market prediction (Nurmiaty *et al.*, 2019).

4. Crop Growth Monitoring System (CGMS) Based on Geospatial Application

Nowadays, monitoring of crop growth using the integration of geospatial based technologies have started to arise. The systems are implemented both in macro (such as mapping, surveying, land use and land cover classification) and micro levels of agricultural activities (such as mapping of ground water resources, drainage pattern, variable rate application and input management) (Geospatial Media and Communication, 2015; Chong *et al.*, 2017). A framework to establish CGMS is described by Clevers *et al.*, (1994) which focusing on integrating optical remote sensing data from various sources to estimate the parameters such as leaf area index (LAI), leaf angle distribution (LAD), and leaf colour (optical properties in the photosynthetically active radiation (PAR) region). Table 2 presents detailed system of CGMS that have been developed around the world. Global Information

and Early Warning System (GIEWS) is meant to be the first crop growth monitoring model developed and provided information on food production. Modification of certain system is done to establish other monitoring systems based on specific region and crops interest.

System	Year of establishing	Input/Parameter	Output of system
Global Information and Early Warning System (GIEWS) (FAO, n.d.)	1970	 Auxiliary data Rainfall estimate NDVI Agriculture stress index (ASI) 2013 	 Regular bulletin Market on globa scale Specific regiona report
Famine Early Warning System Network (FEWSNET) (Funk & Verdin, 2009)		 Agro-climatology data Field assessment Market price monitoring Nutrition surveillance conflicts 	 Decision support to food assistance programs Quantify chances in planting area with crop yield
World Food Studies (WOFOST) (Diepen & Wit, 2014)	1986	Weather dataCrop dataSoil water balance data	Growth and crop production analysis
Monitoring Agriculture with Remote Sensing (MARS) Crop Yield Forecasting System (MCYFS) (Boogard, <i>et</i> <i>al.</i> , 2007)		Weather dataCrop model simulationBiophysical parameter	 Operational estimate area Yield and production Independent evidence Crop maps
Crop watch (Wu <i>et al.</i> , 2015)		 Global Rainfall, temperature, photosynthetically active radiation, potential biomass Regional Vegetation health index, vegetation condition index National / Sub - regional Detailed crop conditional analysis 	 Crop maps Timely, reliable independent prediction of crop condition and production within China and global
United States Department of Agriculture — Foreign Agriculture Services (USDA — FAS) (Baruth <i>et al.</i> , 2008)		 Extraction and process of agrometeorological data Visualize data from TOPEX/Poseidon Jason - 1 Satellite GLAM Project (2002) Semi - automated classification 	 Prediction of globa crop production Market intelligence
China Agriculture Remote Sensing Monitoring System (CHARMS)	2001	 algorithm and remote sensing Weather data Crop characteristics data Soil information data Field survey data 	• Crop growt condition at differer level of aggregation

Table 2. Crop growth monitoring systems around the world.

System	Year of establishing	Input/Parameter	Output of system
(Huang <i>et al.</i> , 2011)	•	Administrative region vector data Agro - meteorological modelling Statistical analysis tools	
GEOGLAM (Fritz <i>et al.</i> , 2019)	2011 •	Crop growing conditions Crop status Agro - climatic conditions	• Agricultural market assessment system
World Food Program Seasonal Monitor (Fritz <i>et al.</i> , 2019)	2014 •	Near real - time rainfall estimate (CHIRPS) NDVI - MODIS Anomalis of parameters Seasonal explorer data Price forecast information	 Monitoring of growing season status Early warning Visualized platform from World Food Program (WFP)
Anomally HotSpots of Agriculture Production (ASAP) (Rembold <i>et al.</i> , 2017)	2017 •	Rainfall estimation NDVI - Remote sensing Agricultural Monitoring Experts Earth observation analysis	• Unfavourable growing area identification for crops and rangeland

4.1 Remote Sensing-Based Mapping

Mapping using remote sensing is one of the essential fundamental for crop growth monitoring. The component helps in producing accurate crop maps throughout their growing season (Li & Chen, 2011; Song *et al.*, 2017; Sousa & Small, 2019) hence reassure for precise decision making. Recently, increase application of remotely sensed data for monitoring altered by the availability of open data, advanced machine learning methods, and access to cloud computing platforms to handle big data storage and processing (Kussul *et al.*, 2018; Rudiyanto *et al.*, 2019). Apart from that, these methods also provide a cost-effective and site-specific assessment for monitoring the crop growth condition in real-time (Carolita *et al.*, 2018).

Weather data

Satellite data sources for mapping can be obtained through optical product (Landsat, Sentinel-2, MODIS, RapidEye, SPOT and PROB-V) and synthetic aperture radar (SAR) or microwave product (Sentinel-1, RADARSAT) (Rudiyanto *et al.*, 2019). Optical systems measure reflected sunlight and provide spectral properties of their targets. This system is known to be susceptible to the environment especially on cloud cover which resulting in difficulties for image classification and discrimination (Tan *et al.*, 2012; Kussul *et al.*, 2018). Whilst, SAR or microwave data are more stable towards atmosphere factors. As mentioned by Zainol *et al.*, (2019) feasible use of hyperspectral sensing for discriminating vegetation species and its potential use for habitat mapping.

However, selection of this method requires a better understanding of the complex relationship between the object and sensor parameter such as frequency, polarization setting and incidence angle (Yuzugullu *et al.*, 2017). Images data were collected through the

reflection of (red, green, blue and near-infrared, NIR) wavelength (Fieuzal *et al.*, 2016). Berhane *et al.*, (2018) approach mentioned that, combination of few nonparametric classifiers such as decision-tree-rule-based (RB), random forest (RF) can be coupled to improve overall accuracy (OA) of the image results produced. Table 3 shows satellite types that are commonly used in agricultural industry.

Types of satellite	Launch year	Resolution	Revisit cycle	Spectral band (µm)
Landsat 7ETM	1999	15–60 m	16 days	Blue (0.44–0.5) Green (0.52–0.60) Red (0.63–0.69) NIR (0.77–0.90) SWIR 1 (1.55–1.75) TIR (10.31–12.36) SWIR 2 (2.06–2.35) Pan (0.52–0.90)
MODIS	2000	500 m	1–2 days	 (2.00 2.55) Fair (0.52 0.50) *Bands are depending on its primary use. Available bands: 1 (620–670), 2 (841–876), 3 (459–479), 4 (545–565), 5 (1230–1250), 6 (1628–1652), 7 (2105–2155), 20 (3.66–3.840), 21 (3.929–3.989), 22 (3.929–3.989), 23 (4.020–4.080), 31 (10.780–11.280), 32 (11.770–12.270)
SPOT 5	2002	5–20 m	2–3 days, depending on latitude	Red (610–680) NIR (780–890) SWIR (1,580–1,750)
RapidEye (5 m)	2008	5m	Daily (off- nadir)/5.5 days (at nadir)	Blue (0.44–0.51) Green (0.52–0.59) Red (0.63–0.69) Red Edge (0.69–0.73) NIR (0.76–0.85)
SPOT 6	2012	1.5m (5–10 m accuracy)	Provide option of daily revisit	Blue (0.45–0.52) Green (0.53–0.59) Red (0.63–0.70) NIR (0.76–0.90)
Landsat 8	2013	15–30 m	Circle the earth every 98.9 minutes	Blue (0.45–0.51) Green (0.53–0.59) Red (0.64– 0.67) NIR (0.85–0.88) SWIR 1 (1.57–1.65) TIR 1 (10.6–11.2) TIR 2 (11.5–12.5) SWIR 2 (2.11–2.29) Cirrus (1.36–1.38) Pan (0.50–0.68)
Project for on Board Autonomy (PROBA-V)	2013	1 km–300 m	90 % daily coverage of equatorial zones and 100 % two- daily imaging	Blue (0.46; FWHM 0.042) Red (CWL 0.66; FWHM 0.082) NIR (0.83; FWHM 0.012) SWIR (1.61; FWHM 0.089)
Sentinel-2	2015		10 days at the equator with one satellite, five days with two satellite	Coastal (0.442) Blue (0.492) Green (0.559) Red (0.665) Vege Red (0.704) Vege Red (0.739) Vege Red (0.780) NIR (0.833) Narrow NIR (0.864) Water Vapour (0.943) SWIR Cirrus 1.377 SWIR (1.610) SWIR (2.186)

Table 3. Types of satellite commonly used for agriculture studies.

(NIR — Near Infrared, SWIR — Shortwave Infrared, CWL Central wavelength, FWHM — Full width at half maximum).

Therefore, in monitoring black pepper growth and condition, mapping based on satellite might give advantages in reducing cost and provide more accurate real-time data since this crop are labour dependent. However, to obtain clear and concise data from remote sensing sometimes withstanding issues like clouds cover and low spectral resolution which require expertise to handle such situation.

4.2 Unmanned Aerial Vehicle (UAV) based Mapping

Unmanned aerial vehicles (UAV) have been used for range of purposes including soil sampling, irrigation management, precision spraying, mechanical weeding, and crop harvesting (Bonadies *et al.*, 2016; Mat Su *et al.*, 2017). Apart from remote sensing based satellite images, UAV started to get attention among agricultural practitioner considering their capabilities to monitor (Chang *et al.*, 2017) and capture clearer image at specific height (Grenzdörffer, 2014) without the disturbance of cloud cover. Besides that, classification methods from UAV images may exhibits the effect of salt and pepper of the data (Chen *et al.*, 2019). Despite its capabilities, this UAV are rarely being implemented on small scale cultivation since it requires high investment and skills to handle this technology. Hence, a better approach needs to be strategized either by the authority or responsible organization in order to enhance the application of UAV on small scale cultivation.

4.3 Monitoring Assessment

To improve crops productivity, farmers need to have detailed understandings on crop growth status during specific development stage throughout the growing season (Du & Noguchi, 2017). Using geospatial technology, monitoring of black pepper might help in reducing cost of production since black pepper are recorded as one of the commodity crops with high production cost issues (Kamarudin *et al.*, 2013; Paduit *et al.*, 2018). Detection of individual crops change based on variation of colour through satellite image (Martinez, 2017) may help to identify neither nutrient requirement nor pest or disease infection on individual vines hence fill in the gap on black pepper total nutrient uptake and distribution in different parts (Paduit *et al.*, 2018).

Analyzation of vegetation indices calculation such as normalized difference vegetation index (NDVI), leaf area index (LAI), ratio vegetation index (RVI), and perpendicular vegetation index (PVI) (Panda *et al.*, 2010; Martinez, 2017; Xue & Su, 2017) will derive an equation obtained from different shades of colour obtained from the images thus resulting an information for decision making (Raeva *et al.*, 2019). Through the model, growth monitoring activity might grow and successful of each model will lead towards a better system as grown in other developed countries (Sharifi, 2000; Meng *et al.*, 2006; Huang *et al.*, 2011). The difference in reflected waves of different green leaves and crops canopy enable various analysis such as crop classification, pest disease detection and growing pattern of the crop from time to time. In Malaysia, monitoring of crops using geospatial only focus mostly on rice (refer Table 4) and large-scale cultivation commodity crops such as oil palm.

Hence, implementing geospatial application for black pepper are expected to show progression for the crops and arouse improvement on other small-scale cultivation in Malaysia.

	Area of study	Purpose of study	Subject of Study	Geospatial instrument	Methods of Analysis
(Sousa <i>et</i> al., 2019)	Mapping and monitoring	Mapping and monitoring using optical and thermal measurement	Rice	Landsat 4–8 image time series.	 Spatiotemporal characterization Temporal mixture modelling
(Franch <i>et</i> <i>al.</i> , 2019)	Forecasting	Developing new crop model based on Difference Vegetation Index (DVI) extracted from MODIS data	Winter wheat	MODIS	• (DVI)
(Defourny <i>et</i> <i>al.</i> , 2019)	Monitoring	Propose methods and develop an open source system suitable for most cropping systems.	Maize Vegetables Wheat Sunflower Rapeseed Soybean Rice Cassava wheat-oat Sorghum Millet Sesame Cotton Barley Fodder crops Oilseed crops	Copernicus Sentinel-2	Sen2-Agri system
(Li <i>et al.</i> , 2019)	Monitoring and classification	Exploring the potential of L- band fully polarimetric UAVSAR for monitoring and classification of crops	Almond Walnut Alfalfa Winter wheat Corn Sunflower tomato	Uninhabited Aerial Vehicle Synthetic Aperture Radar (UAVSAR)	 Linear polarization (HH, HV, VV) Polarimetric decomposition (Cloude-Pottier & Freeman- Durden)
*(Rudiyanto et al., 2019)	Mapping, monitoring and phenology study	Mapping and monitoring of rice growth extent and cropping patterns over a large area.	Rice	• Temporal Sentinel-1 Google Earth Engine (GEE) cloud-based platform.	 K-means clustering Hierarchical cluster analysis (HCA) Visual interpretation of VH polarization

Table 4. Geospatial application for crop monitoring.

	Area of study	Purpose of study	Subject of Study	Geospatial instrument	Methods of Analysis
(Kern <i>et al.</i> , 2018)	Forecasting	Yield simulation using multiple linear regression model	Winter wheat Rapeseed Maize sunflower	 Open Database for Climate Change Related Impact Studies in Central Europe (FORESEE) Medium-Range Weather Forecast (ECMWF) ERA-Interim database MODIS sensor on Terra 	time series profile • Multiple linear regression models - Co- linearity - Country- level models - Meteorolo gical data - Soil data • NDVI
*(Che Ya <i>et al.</i> , 2018)	Monitoring	Early stage of crop monitoring	Rice	satellite RGB digital camera Multirotor UAV 	Spatial analysis
*(Abd Hamid <i>et</i> <i>al.</i> , 2017)	Monitoring	Identification of spatial distribution of N, P, and K at two pepper farms planted in hilly topography	Black pepper	ArcGIS	 Conceivable correlation Kriging interpolation method
(Carolita <i>et</i> <i>al.</i> , 2018)	Monitoring and phenology study	Growth profile analysis to estimate productivity age of oil palm	Oil Palm	• SPOT 6	 NDVI analysis Regression analysis
*(Mohd Hazir & Tuan Muda, 2018)	Mapping and classification	Viability determination of spectral analysis to detect rubber smallholdings using satellite imagery	Rubber	• Landsat 8 OLI	 False Colour Method Unsupervised Classification Supervised Classification Twenty-seven Spectral Vegetation Indices (SVIs)
(Chang <i>et</i> <i>al.</i> , 2017)	Monitoring	Monitoring of Sorghum (Sorghum bicolor) using an Unmanned Aerial System (UAS)	Sorghum	 UAV-DJI Phantom 2 vision platform, 14 Ground control point (GCP) Real-time kinematic (RTK) GPS unit 	 Processing of UAS data Digital Terrain Model (DTM) Digital Surface Model (DSM)

	Area of study	Purpose of study	Subject of Study	Geospatial instrument	Methods of Analysis
(Fieuzal <i>et</i> <i>al.</i> , 2016)		Yield estimation using artificial neural networks	Corn	 Optical data Formosat-2 SPOT 4/5 Microwave data TerraSAR-X 	 Crop Height Model (CHM) generation Plant height extraction Growth analysis with growth curve Diagnostic approach Real-time approach
*(Ghobadifa r <i>et al.</i> , 2016)	Monitoring	Detection of sheath blight using spot 5	Rice	 Radarsat-2 SPOT 5	ENVI 4.8SPSS software
(Nandibewo or <i>et al.</i> , 2015)	Monitoring	Remotely monitoring maize crop	Maize	Landsat 8 OLI/TRIS	 MATLAB (2011a) Tool NDVI analysis
* (Rowshon & Amin, 2010)	Monitoring	GIS-based irrigation water management for rice	Rice	• MapBasic	 Water balance model Cumulative Relative Water Supply (CRWS) Ponding Water Index (PWI) GIS user- interface development

* Indicates the study was conducted in Malaysia.

5. Limitations to Implement Geospatial Technology on Black Pepper Cultivation

Earth observation (EO) has now considered as easily accessible data since the data can be retrieved freely (Kussul *et al.*, 2018). Reliable and accurate crop classification maps are an important data source for agricultural monitoring and food security assessment studies (Orynbaikyzy *et al.*, 2019). Anyhow, to obtain reliable data for small scale cultivation such as black pepper is challenging since the activities are done by small farmers and their location are mostly not a hot spot in order to be recorded frequently. Apart from that, geospatial technology requires specialists in order to run the analysis especially during implementation level yet, Malaysia is still not enough of expertise in this industry. Government policies are known to be one of the important drivers of technology utilization (Geospatial Media and Communication, 2015). Thereupon, both public and private agencies are needed in order to enhance the growth of this technology to be adapt in small scale crop cultivation.

Next, black pepper in Malaysia mostly being planted in the hilly area where soil erosions are common especially during raining seasons. Thus, in order to collect ground data, installation of durable equipment with well establish shelf life are preferred to sustain data transmission for the cultivation area. This might lead to add in cost since high quality equipment are preferred. As mentioned by Rosli *et al.* (2013), circumstances that affect the implementation of technology in black pepper cultivation are education level, farming experiences and total of pepper vines. Thence, it may be tough to convince farmers to apply geospatial for their crops improvement. Again, government and agencies play a role to convey intensive agriculture extension and support in order to ensure consummation of geospatial technology for black pepper cultivation.

6. Conclusion

In conclusion, geospatial technology is proved to improve crop monitoring, yield estimation and productivity. However, their implementation should be expended for small scale cultivation such as black pepper since these crops are profitable commodity crops for most farmers in Malaysia. To attain this technology implementation for small scale area, various efforts need to consolidate. Efforts such as enhancing farmers knowledge on geospatial technology as well as proper management practice on black pepper is one of the essential. Next, cooperation between farmers, government and private sector is essentially needed. Thus, black pepper farmers could enhance their crop productivity and sustain Malaysia's black pepper quality.

This study is based on comprehensive study focusing only on few relatable studies on geospatial technology and black pepper cultivation since there are limitations on black pepper study especially using geospatial technology. Therefore, consistent study is suggested to improve black pepper productivity; especially for small scale cultivation in the future.

Author Contributions: Siti Zul Lailee Kamsan; writing—original draft preparation, Wan Nor Zanariah Zainol@Abdullah; writing—review and editing.

Funding: No external funding was provided for this research.

Acknowledgments: In this segment, you may acknowledge any support that is not addressed by the author's contribution or funding sections.

Conflicts of Interest: The authors declare no conflict of interest.

References

Abraham, A. (2018) .The trend in export, import and production performance of black pepper in India. *International Journal of Pure and Applied Mathematics*, *118*(18 Special), 4795–4800.

- Aziemah, J. N. *et al.* (2017). Peluang dan potensi tanaman lada hitam di Sabah : Persepsi penerimaan penduduk daerah Tenom. *e-Academia Journal*, 6(2), 1–191.
- Baruth, B. et al. (2008). The use of Remote sensing within the MARS crop yield monitoring system of the European commission. The International Archives of the Photogrammetry, Remote Sensing and

SpatialInformationSciences.2,XXXVII.Retrievedfromhttps://www.isprs.org/proceedings/XXXVII/congress/8_pdf/10_WG-VIII-10/02.pdf.

- Berhane, T. M. *et al.* (2018). Decision-tree, rule-based, and random forest classification of high-resolution multispectral imagery for wetland mapping and inventory. *Remote Sensing*, 10(4). doi: 10.3390/rs10040580.
- Bermawie, N. *et al.* (2019). Morphological characteristics, yield and quality of black pepper Ciinten variety in three agro ecological conditions. *International Conference on Food Science & Technology*, 292(1). doi: 10.1088/1755-1315/292/1/012065.
- Bonadies, S., Lefcourt, A. & Gadsden, S. A. (2016). A survey of unmanneed ground vehicle with application to agricultural and environmental sensing. *Autonomous Air and Ground Sensing Systems for Agricultural Optimization and Phenotyping*. SPIE. doi: 10.1117/12.2224248.
- Boogard, H., Roller, J. A. te & Diepen, K. van (2007). In B. Baruth, G. Genovese, and O. Leo (Eds) *CGMS Version 9.2 User Manual and technical documentation*. Italy: European Communities.
- Carolita, I. *et al.* (2018). Growth profile analysis of oil palm by using spot 6 the case of North Sumatra. *International Journal of Remote Sensing and Earth Sciences (IJReSES)*, 12(1), 21. doi: 10.30536/j.ijreses.2015.v12.a2669.
- Chang, A. *et al.* (2017). Crop height monitoring with digital imagery from Unmanned Aerial System (UAS). *Computers and Electronics in Agriculture2*, 141, 232–237. doi: 0168-1699.
- Chao-yun, H. A. O. *et al.* (2012). Modeling the potential geographic distribution of black pepper (*Piper nigrum*) in Asia Using GIS Tools', *Journal of Integrative Agriculture*, 11(4), pp. 593–599. doi: 10.1016/S2095-3119(12)60046-X.
- Charyulu, K. R. C. *et al.* (2019). Case studies on the utilization of geospatial technology for sustainable agriculture. *International Journal of Current Microbiology and Applied Sciences*, 8(03), 112–120. doi: 10.20546/ijcmas.2019.803.016.
- Chen, L. et al. (2019). Water requirement for irrigation of complicated agricultural land by using classified airborne digital sensor images. Journal of Indian Society of Remote Sensing, 47, 1307–1314. Retrieved from https://link.springer.com/article/10.1007/s12524-019-01007-4.
- Chong, K. L. *et al.* (2017). A review of remote sensing applications for oil palm studies. *Geo-Spatial Information Science*, 20(2), 184–200. doi: 10.1080/10095020.2017.1337317.
- Clevers, J. G. P. *et al.* (1994). A framework for monitoring crop growth by combining directional and spectral remote sensing information. *Remote Sensing of Environment*, 50, 161–170.
- Defournya, P. *et al.* (2019). Near real time agriculture monitoring at national scale at parcel resolution Performance assessment of the sen2 agriculture automated system. *Remote Sensing of Environment*, 2, 551–568.

- Diepen, K. Van & Wit, A. De. (2014). The WOFOST model, its principles, implication, main parameters and examples of use, JRC European Commission. Retrieved on November 11, 2019 from https://www.wur.nl/en/Research-Results/Research-Institutes/Environmental-Research/Facilities-Products/Software-and-models/WOFOST/Documentation-WOFOST.htm
- Du, M. & Noguchi, N. (2017). Monitoring of wheat growth status and mapping of wheat yield within field spatial variation using color images from UAV Camera system. *Remote Sensing*, 9(289). doi: 10.3390/rs9030289.
- Ehbrecht, M. *et al.* (2016). Experimental biodiversity enrichment in oil-palm-dominated landscapes in Indonesia. *Frontiers in Plant Science*, 07(October), 1–15. doi: 10.3389/fpls.2016.01538.
- FAO. (n. d.). *GIEWS Global Information and Early Warning System*, *Food and Agricultural Organization of the United Nation*. Retrieved from http://www.fao.org/giews/background/en/.
- Fardusi, M. J., Chianucci, F. & Barbati, A. (2017). Concept to practice of geospatial-information tools to assist forest management and planning under precision forestry framework: A review. *Annals of Silvicultural Research*, 41(1), 3–14. doi: 10.12899/asr-1354.
- Fieuzal, R., Marais Sicre, C. & Baup, F. (2016). Estimation of corn yield using multi-temporal optical and radar satellite data and artificial neural networks. *International Journal of Applied Earth Observation and Geoinformation*, 57, 14–23. doi: 10.1016/j.jag.2016.12.011.
- Franch, B. *et al.* (2019). Remote sensing based yield monitoring application to winter wheat in United States and Ukraine. *International Journal Applied Earth Observation Geoinformation*, 76, 112–127.
- Fritz, S. et al. (2019). A comparison of global agricultural monitoring systems and current gaps. Agricultural Systems, 168(July 2018), 258–272. doi: 10.1016/j.agsy.2018.05.010.
- Funk, C. & Verdin, J. P. (2009). Real-time decision support systems: The femine early warning system network. Spatial Demography, 295–320. doi: https://doi.org/10.1007/978-90-481-2915-7_17.
- Geospatial Media and Communication. (2015). Geospatial technology in agriculture industry trends & prospects 2015. India.
- Ghobadifar, F. *et al.* (2016). Detection of BPH brown planthopper sheath blight in rice farming using multispectral remote sensing. *Geomatics, Natural Hazards and Risk*, 7(1), 237–247. doi: 10.1080/19475705.2014.885468.
- Grenzdörffer, G. J. (2014). Crop height determination with UAS point clouds. International Archives of the Photogrammetry, Remote Sensing and Spatial Information Sciences — ISPRS Archives, 135–140. doi: 10.5194/isprsarchives-XL-1-135-2014.
- Hazir, M. H. M. & Muda, T. M. T. (2018). The viability of remote sensing for extracting rubber smallholding information: A case study in Malaysia. *Egyptian Journal of Remote Sensing and Space Science*, (xxxx), 1–13. doi: 10.1016/j.ejrs.2018.05.001.

- Huang, Q. et al. (2011). China crop growth monitoring system-methodology and operational activities overview. International Geoscience and Remote Sensing Symposium (IGARSS), 2961–2964. doi: 10.1109/IGARSS.2011.6049837.
- Izzah, A. H. & Asrina, W. . W. (2019). Black pepper in Malaysia: An overview and future prospects. *Agricultural Reviews*, 40(4). doi: 10.18805/ag.r-129.
- Izzah, A. H., Asrina, W. Y. W. & Ahmed, O. H. (2017). Spatial variability of NPK in black pepper farm on hilly topography. *International conference on Sustainable Soil Management*, 103–106.
- Kandiannan, K. *et al.* (2002). Allometric model for leaf area estimation in black pepper. *Journal of Agronomy* & *Crop Science*, *188*, 138–140.
- Kern, A. *et al.* (2018). Statistical modelling of crop yield in central Europe using climate data and remote sensing vegetation indices. *Agricultural and Forest Meteorology*.
- Kho, P. E. & Shang, C. Y. (2016). Novel farming innovation for high production of black pepper (*Piper nigrum* L.) planting materials. *Journal of Agricultural Science and Technology B*, 7(5), 23–25. doi: 10.17265/2161-6264/2017.05.001.
- Krishnamoorthy, B. & Parthasarathy, V. A. (2009). Improvement of black pepper. CAB Reviews Perspectives in Agriculture Veterinary Science Nutrition and Natural Resources, 4(85), 1–12. doi: 10.1079/pavsnnr20094085.
- Kumar, T. S. S. & Swarupa, P. U. (2017). Cultivation practices of black pepper in India A Review. International Journal of Innovative Research in Management Studies, 2(5), 21–27.
- Kussul, N. et al. (2018). Crop inventory at regional scale in Ukraine: developing in season and end of season crop maps with multi-temporal optical and SAR satellite imagery. European Journal of Remote Sensing, 51(1), 627–636. doi: 10.1080/22797254.2018.1454265.
- Li, H. et al. (2019). Full year crop monitoring and separability assessment with fully polarimetric L-band UAVSAR: Acase study in Sacramento Valley California. International Journal Applied Earth Observation Geoinformation, 1–12. doi: .1037//0033-2909.I26.1.78.
- Li, Z. & Chen, Z. (2011). Remote sensing indicators for crop growth monitoring at different scales. *IGARSS*. Republic of China: IEEE.
- Malaysia Pepper Board. (2018). *MPB PenanamanLada.pdf*, *Panduan Pembajaan Lada Dan Kekurangan Nutrient*. Retrieved from mpb.gov.my/mpb/index.php/ms/media4/penerbitan/brosur.
- Martinez, A. I. (2017). Precision agriculture for Iraq's and Syria post-conflict recovery. GIS Resources.
- Meng, J. H., Wu, B. F. & Li, Q. Z. (2006). A global crop growth monitoring system based on remote sensing. International Geoscience and Remote Sensing Symposium (IGARSS), (February), 2277–2280. doi: 10.1109/IGARSS.2006.589.

- Ministry of International Trade and Industry. (2018). *Industry4WRD: National Policy on Industry 4.0.* Malaysia: Ministry of International Trade and Industry.
- Nandibewoor, A., Saleem.B.Hebbal & Hegadid, R. (2015). Remote monitoring of maize through satellite multispectral imagery. In *International Conference on Advanced Computing Technologies and Application 2015*. India: Procedia Computer Science, 344–353.
- Norasma, Y. N. *et al.* (2018). Rice crop monitoring using multirotor UAV and RGB digital camera at early stage of growth. In *IOP Conference Series: Earth Environment Science*, 12095. doi: 10.1088/1755-1315/169/1/012095.
- Nurmiaty *et al.* (2019). Developing agricultural land geospatial information in supporting regional food resilience. In *The International Conference on Geoscience*.
- Orynbaikyzy, A., Gessner, U. & Conrad, C. (2019). Crop type classification using a combination of optical and radar remote sensing data a review. *International Journal of Remote Sensing*. doi: 10.1080/01431161.2019.1569791.
- Paduit, N. *et al.* (2018). Nutrient uptake and distribution in black pepper. *Better Crops with Plant Food*, 102(4), 24–27. doi: 10.24047/bc102424.
- Panda, S. S., Ames, D. P. & Panigrahi, S. (2010). Application of vegetation indices for agricultural crop yield prediction using neural network techniques. *Remote Sensing*, 2(3), 673–696. doi: 10.3390/rs2030673.
- Prim, A. (2017). An Increasing Role of Geospatial Technologies in Agriculture Management, GIS Resources. Uttar Pradesh, India: Spatial Media and Services Enterprises. Retrieved from www.deimosimaging.com.
- Qing, H. et al. (2011). China CGMS methodology and operational activities overview. in IGARSS. China: IEEE.
- Raeva, P. L., Šedina, J. & Dlesk, A. (2019). Monitoring of crop fields using multispectral and thermal imagery from UAV. *European Journal of Remote Sensing*, 52(sup1), 192–201. doi: 10.1080/22797254.2018.1527661.
- Ravindran, P. N. & Kallupurackal, J. A. (2012). Black pepper. In K.V. Peter (Ed) Handbook of Herbs and Spices (2nd ed.). Woodhead Publishing Limited. doi: 10.1533/9780857095671.86.
- Rembold, F. et al. (2017). ASAP Anomaly hot spots of agriculture production, a new early warning decision support system developed by the Joint Research Centre. In 2017 9th International Workshop on the Analysis of Multitemporal Remote Sensing Images. IEEE. doi: 10.1109/Multi-Temp.2017.8035205.
- Rosli, A., Radam, A. & Rahim, K. A. (2013). Technology adoption in pepper farming: A case study in Sarawak, Malaysia. *The Internacional Journal of Social Sciences*, 1, 19–22.
- Rowshon, M. K. and Amin, M. S. (2010). GIS based irrigation water management for precision farming of rice. *International Journal of Agriculture and Biological Engineering*, 3(3), 27–35. doi: 10.3965/j.issn.1934-6344.2010.01.027-035.

- Rudiyanto *et al.* (2019). Automated near-real-time mapping and monitoring of rice extent, cropping patterns, and growth stages in Southeast Asia using Sentinel-1 Time Series on a Google Earth engine platform. *Remote Sensing*, *11*(14), 1666. doi: 10.3390/rs11141666.
- Sanny, L., Polla, J. R. & Fatmawati, I. (2018). The analysis of export potency for Indonesian pepper. *Pertanika Journal of Social Sciences & Humanities*, 26, 237–246.
- Shafinah, K. *et al.* (2013). Kebolehcapaian nasihat bagi pengurusan penyakit tanaman oleh pekebun kecil lada hitam , Sarawak : Tinjauan awal. *Malaysian Journal of Society and Space*, *9*(2), 17–26.
- Sharifi, M. A. (2000). Crop inventory and production forecasting using remote sensing and agrometeorological models: The case of major agricultural commodities in Hamadan province, Iran. *International Archives of Photogrammetry and Remote Sensing*, XXXIII, 1364–1372.
- Sivaraman, K. *et al.* (1999). Agronomy of black pepper (*Piper nigrum* L.) A review. *Journal of Spices and Aromatic Crops*, 8(1), 1–18.
- Song, Q. *et al.* (2017). In-season crop mapping with GF-1/WFV data by combining object-based image analysis and random forest. *Remote Sensing*, 9(11). doi: 10.3390/rs9111184.
- Sousa, D. & Small, C. (2019). Mappring and monitoring rice agriculture with multisensor temporal mixture models.
- Srinivasan, V., Srambikkal, H. & Dinesh, R. (2007). Nutrient management in black pepper. CABI (January).
- Su, A. S. M. et al. (2017). Teknologi aplikasi dron untuk pertanian. In Persidangan Kebangsaan Pemindahan Teknologi 2017 (CONFERTECH), (December), 44–48.
- Sulok, K. M. T. *et al.* (2018). Introducing natural farming in black pepper (*Piper nigrum* L.) cultivation. *International Journal of Agronomy*, 2018, 1–6. doi: 10.1155/2018/9312537.
- Tan, K. P., Kanniah, K. D. & Cracknell, A. P. (2012). A review of remote sensing based productivity models and their suitability for studying oil palm productivity in tropical regions. *Progress in Physical Geography*, 36(5), 655–679. doi: 10.1177/0309133312452187.
- Wu, B. *et al.* (2015). Global crop monitoring: A satellite based hierarchical approach. *Remote Sensing*, 7(4). doi: 10.3390/rs70403907.
- Xue, J. & Su, B. (2017). Significant remote sensing vegetation indices: A review of developments and applications. *Journal of Sensors*, 2017, 1–17. doi: 10.1155/2017/1353691.
- Yap, C. A. (2012a). Determination of nutrient uptake characteristic of black pepper (*Piper nigrum* L.). Journal of Agricultural Science and Technology B, 2, 1091–1099. doi: ISSN 1939-1250.
- Yap, C. A. (2012b). Impact of different fertilization methods on the soil , yield and growth performance of black pepper (*Piper nigrum* L.). *Malaysian journal of society and spacesian Journal of Soil Science*, 16, 71–87. doi: 1394-7990.

- Yap, C. A. (2016). Efficacy of organic products as black pepper foliar fertilizer. *International Journal of Environment, Agriculture and Biotechnology*, 1(3), 586–592. doi: 10.22161/ijeab/1.3.42.
- Yap, C. A. & Jarroop, Z. (2018). Residue levels and dissipation behaviors of chlorpyrifos in black pepper berries and soil. *Food Research*, 2(December), 587–593. doi: https://doi.org/10.26656/fr.2017.2(6).127 Abstract.
- Yuzugullu, O. *et al.* (2017). Determining rice growth stage with xband SAR a metamodel based inversion. *Remote Sensing of Environment*, 9. doi: 10.3390/rs9050460.
- Zainol, W. N. Z. A. et al. (2019). Spectral discrimination of bulloak (Allocasuarina leuhmannii) and associated woodland for habitat mapping of the endangered bulloak jewel butterfly (Hypochrysops piceata) in southern Queensland. Journal of Applied Remote Sensing, 8.
- Zambon, I. *et al.* (2019). Revolution 4.0: Industry vs. agriculture in a future development for SMEs. *Processes*, 7(1), 36. doi: 10.3390/pr7010036.



Copyright © 2020 by Kamsan SZL *et al.*, and HH Publisher. This work is licensed under the Creative Commons Attribution-NonCommercial 4.0 International Lisence (CC-BY-NC4.0)